Land ownership and zoning history



Locality:Belmont



Produced by Integrated Planning

Project: DraftAmend65 13/02/2012

EXTRACT FROM EXISTING LMCC LEP2004 ZONINGS

Subject Lot Metres

Study Area

SKM Auslmage 2010 Aerial Photography

SHEET 2 OF 2

Lake Macquarie City Council recently forwarded a Planning Proposal to the Department of Planning and Infrastructure (DOPI) for Gateway determination, seeking to add part of the Belmont Sportsman's Club site (approximately 1.05 hectares) to 'Schedule 7 – Additional development allowed on certain land' of LM LEP 2004, to enable seniors housing as permissible with development consent.

The subject allotment, Lot 20 DP 1046905, is currently zoned 6(1) Open Space (approximately 0.25 hectares) and 6(2) Tourism and Recreation (approximately 1.75 hectares). Although the allotment has a split zoning, it is entirely in the private ownership of the Belmont Sportsman's Club.

Under the draft Lake Macquarie Local Environmental Plan 2012, the 6(1) Open Space Zone is proposed to be converted to RE1 Public Recreation and the 6(2) Tourism and Recreation Zone is proposed to be converted to a RE2 Private Recreation, SP3 Tourist, or RE1 Public Recreation zone, as applicable.

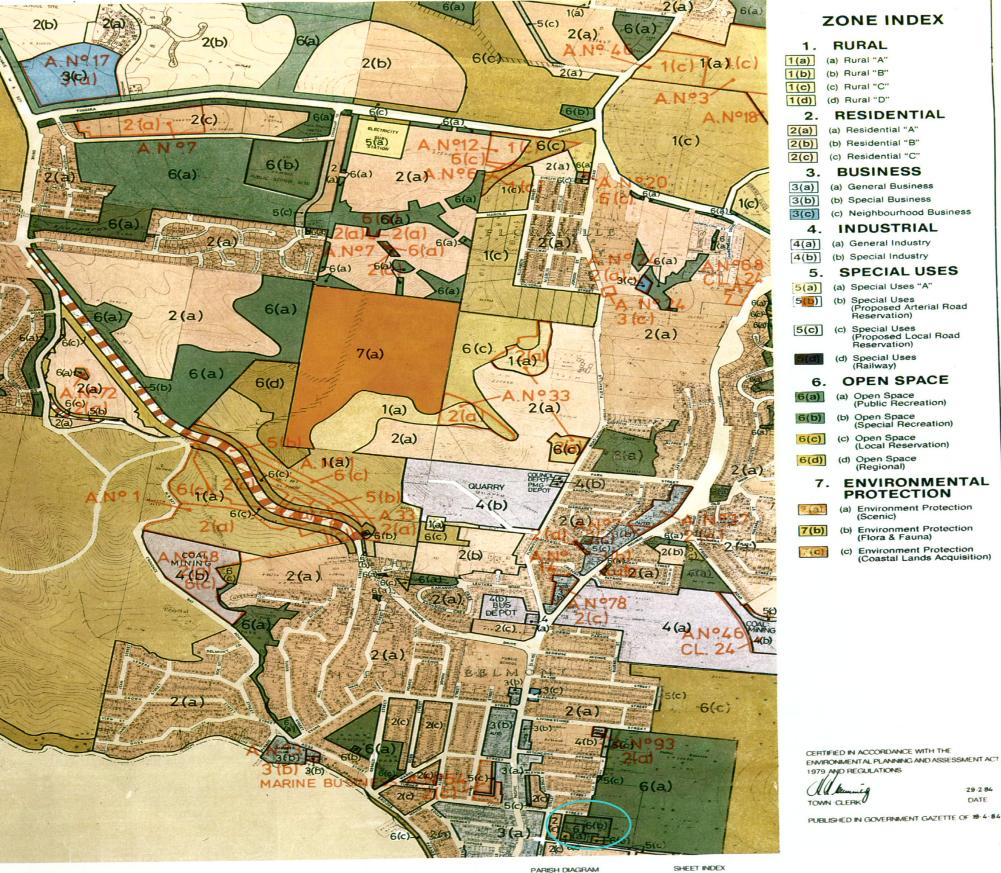
The Department of Planning and Infrastructure (DOPI) have requested Council to update the Land Reservation Acquisition Map of the draft LM LEP 2012 prior to exhibition to show any privately owned land that is zoned public recreation as land to be acquired by Council. The intent of this direction is that all land zoned RE1 Public Recreation would become publicly owned land.

The 6(1) Open Space Zone within the Belmont Sportsman's Club site is a mapping anomaly that results from the previous land ownership and zoning history of the site. Evidence that Council intends the Belmont Sportsman's Club lands to continue to be used for private recreation purposes is provided below.

It is requested that the land zoned 6(1) Open Space within Lot 20 DP 1046905 be rezoned to 6(2) Tourism and Recreation as part of the Planning Proposal to reflect the private recreation use of the

Following exhibition of the Planning Proposal, the matter will be reported back to Council seeking a resolution to proceed with gazettal of the draft LEP Amendment and rezoning. At this time, Council would be informed of the rezoning being added to the Planning Proposal.

At the Committee Meeting on 12 June 2012, Council resolved to proceed with an LEP Amendment to permit senior's housing on part of the Belmont Sportsman's Club site. The proposed rezoning would enable this resolution to be carried out unimpeded by any future acquisition layers within the draft LM LEP 2012. Including the rezoning in the Planning Proposal, is therefore consistent with Council's resolution.



MENTAL PLANNING AND ASSESSMENT ACT, 1979

RIE LOCAL ENVIRONMENTAL PLAN 1984



18

(c) Environment Protection (Coastal Lands Acquisition)

operational in 1999, together with a number of other rezonings and reclassifications across the city. The Bowling Club site was reclassified and rezoned from Community 6(b) to Operational 6(b). The Sportsman's Club site was reclassified and rezoned from Community 6(a) to Operational 6(b). The

The Lake Macquarie Local Environmental

site as a mix of 6(a) Open Space (Public

Recreation) zone reflects the Belmont

Belmont Sportsman's Club and bowling

uses present on the site at the time.

leased land from Council for private

recreational uses.

Recreation) and 6(b) Open Space (Special

Sportsman's Club and bowling green land

When the LM LEP 1984 came into force, the

greens were in the ownership of Council. At

that time, the Belmont Sportsman's Club and

the Bowling Club were separate entities that

The land was reclassified from community to

Recreation). The 6(b) Open Space (Special

Plan 1984 (LM LEP 1984) shows the subject

reclassification and rezoning facilitated the purchase of the land from Council to provide more investment certainty than the long term leases that existed.

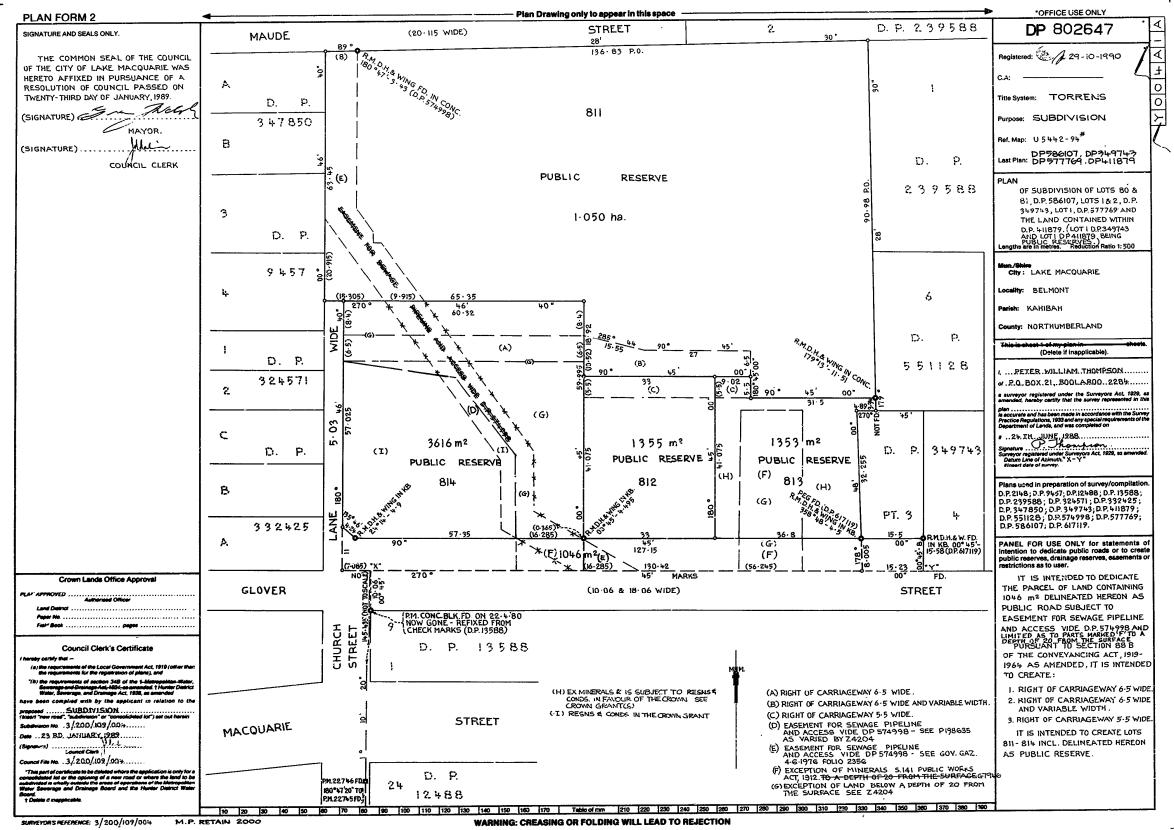
The boundary of the 6(a) and 6(b) zones matches the allotment boundaries at the time, as shown in DP 586107 below. DP 586107 was registered in 1976 and replaced by DP 802657 in 1990 to facilitate the sale of the land from Council to the Bowling Club and Sportsman's Club.

The site and surrounding land was later the subject of a boundary realignment and consolidation of lots to facilitate the merger between the Bowling Club and the Sportsman's Club. The current DP 1046905 was created as a result (registered in 2003).

Copies of DP 586107, DP 802657 and DP 1046905 are all provided below as evidence of the changes to land ownership and the subdivision pattern of subject site and adjoining properties over time.

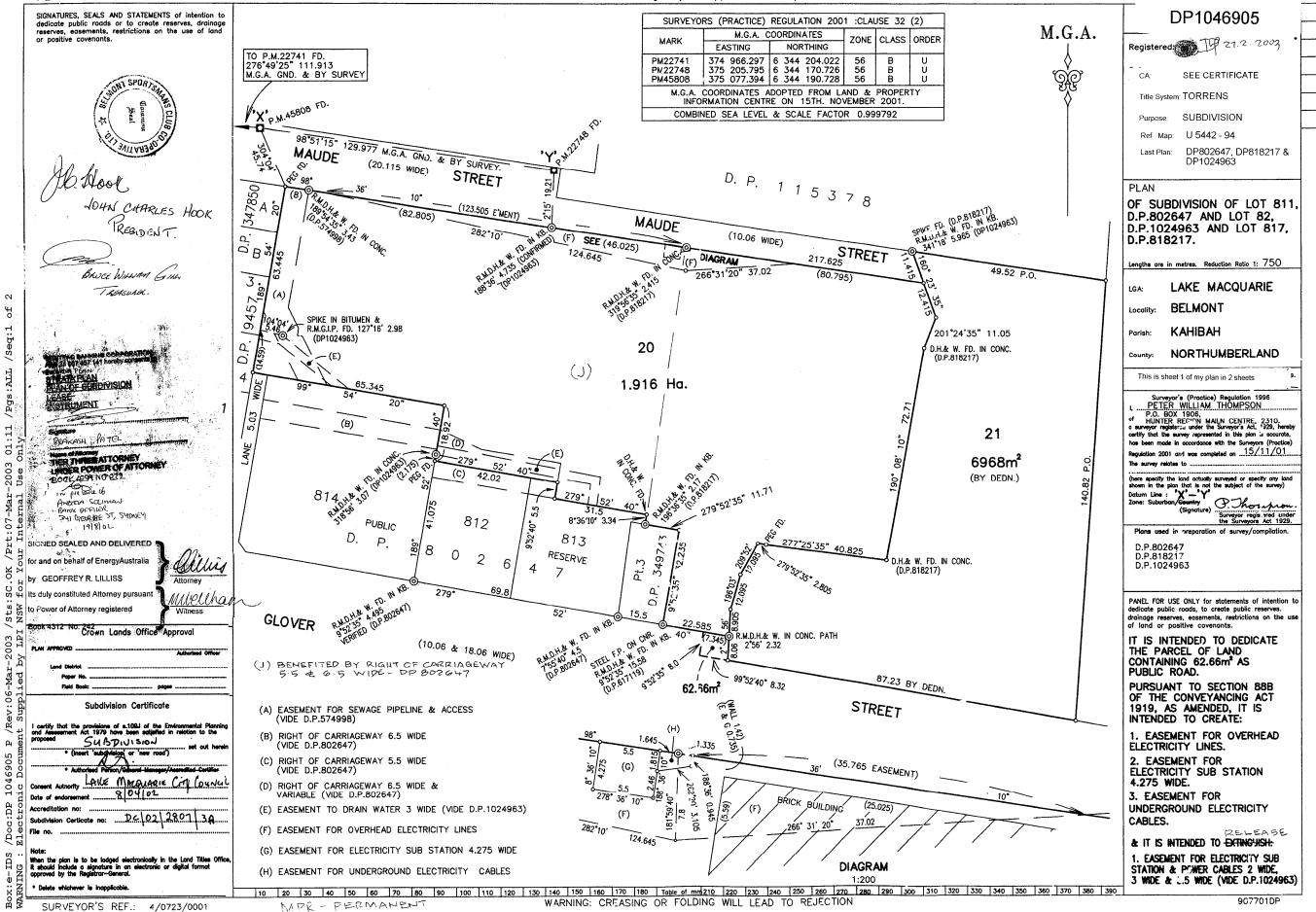
<u>ი⊜*-მ6107</u> . Plan Drawing only to appear in this space. Part Full 2 D.P. 586107 SIGN OF MICE AND SERLS ONLY € RASEMENT FOR SEWER PIPELINE AND ACCESS VIDE D.P.574998(8)
CREATED BY GAZ 4-6-1976 FOL. 2356 Revistered: 5 2 14 -10-1976 CA. Nº 14/5 OF 1-3-1976 P.M. CONC. BLK. FD. tile System: TORRENS pose: SUBDIVISION Ref. Мар: U 5442 - 94^{*} ST. MAUDE 259588 Last Pian: D.P. 239588 D.P. 551128 30-O Printegal JEdwards. CF SUBDIVISION OF LOTS 3, 4 AND 5 D. P 239588 AND LOTS 7 AND 8 D.P. 551128 CONATURE. Reduction Ratio 1: 500 Lengths are in metres. D. P. 239588 **Kon/**Shire D. P. 3457 ATT. LAKE MACQUARIE 80 9923 m² (A) VICTOR PETER KEPREOUS BOOLAROO Serveyors Act, 1929, as by certay that the survey represented in this (15-305) 5 03 Pg 2 amendo needs (Anton Call or Sund 1974) of the Transaction of the Sund 1974 of the Transaction of the Sund 1974 of the Transaction of the Sund 1974 of the Sund 270* D. P. 551128 • (B) 270° 411879 GIN & W. IN RAIL FD. (D P 551128) Panel for use only for statements of intention to decisate public reserves, casements or restrictions as to user. MOT GIVE TELLINE COURT) ELWCHOLD COLLING (0 53) 81 2647 m² Э. 3 419 7 43 270° 620 (10-058 WIDE) ST. GLOVER SURVEYOR'S REFERENCE 14/4 WARNING: CREASING BR FOLDING WILL LEAD TO REJECTION M.P.D A 1, Jack Hayward Wutson, Registrar General for New South Wales, certify that this measure is a photograph rade as a permanent record of a document in $\pm y$ custody this isth day of October, 1970.

aria and



This negative is a photograph made as a permanent record of a document in the custody of the Registrar General this day.

30th October, 1990





1941 Aerial Photograph of Belmont – Belmont Sportsman's Club Site is circled



1964 Aerial Photograph of Belmont – the subject site is circled